

India Meteorological Department (Ministry of Earth Sciences)

BULLETIN NUMBER: 15 (BOB/07/2021)

TIME OF ISSUE: 1950 HOURS IST

DATED: 04.12.2021

FROM: INDIA METEOROLOGICAL DEPARTMENT (FAX NO. 24643965/24699216/24623220)

TO: CONTROL ROOM, NDM, MINISTRY OF HOME AFFAIRS (FAX.NO. 23093750) CONTROL ROOM NDMA (FAX.NO. 26701729) CABINET SECRETARIAT (FAX.NO.23012284, 23018638) PS TO HON'BLE MINISTER FOR S & T AND EARTH SCIENCES (FAX NO.23316745) SECRETARY, MOES, (FAX NO. 24629777) H.Q. (INTEGRATED DEFENCE STAFF AND CDS) (FAX NO. 23005137/23005147) DIRECTOR GENERAL, DOORDARSHAN (23385843) DIRECTOR GENERAL, AIR (23421105, 23421219) PIB MOES (FAX NO. 23389042) UNI (FAX NO. 23355841) D.G. NATIONAL DISASTER RESPONSE FORCE (NDRF) (FAX NO. 26105912, 2436 3260) DIRECTOR, PUNCTUALITY, INDIAN RAILWAYS (FAX NO. 23388503) CHIEF SECRETARY, ANDAMAN & NICOBAR ISLANDS (FAX NO. 03192-232656) CHIEF SECRETARY, ANDHRA PRADESH (FAX NO. 0863-2441029, 08645-246600) CHIEF SECRETARY, GOVT. OF ODISHA (FAX NO. 0674 -2536660) CHIEF SECRETARY, GOVT. OF WEST BENGAL (FAX NO. 033-22144328) CHIEF SECRETARY, TAMIL NADU (FAX NO 044-25672304) CHIEF SECRETARY, PUDUCHERRY (FAX NO 0413-2334145) CHIEF SECRETARY, ASSAM (FAX NO. 0361-2260900) CHIEF SECRETARY, MEGHALAYA (FAX NO 0364-2225978) CHIEF SECRETARY, MIZORAM (FAX NO 0389-2322745) CHIEF SECRETARY, TRIPURA (FAX NO 0381-2414013)

Sub: Cyclonic Storm 'JAWAD' weakened into a Deep Depression over westcentral Bay of Bengal

The **Cyclonic Storm** '**JAWAD**' (Pronounced as JOWAD) over westcentral Bay of Bengal moved northwards with a speed of 9 kmph during past 06 hours, weakened into a **Deep Depression** and lay centered at 1730 hrs IST of today, the 04th December 2021, over westcentral Bay of Bengal near Lat. 16.9°N and Long. 84.8°E, about 180 km east-southeast of Vishakhapatnam (Andhra Pradesh), 260 km south of Gopalpur (Odisha), 330 km southsouthwest of Puri (Odisha) and 420 km south-southwest of Paradip (Odisha).

It is likely **to** move north-northeast wards and **weaken further into a Depression** by tomorrow morning. It is likely to reach Odisha coast near Puri around tomorrow noon. Subsequently, it is likely to continue to move north-northeastwards along Odisha coast towards West Bengal coast and weaken into a well marked low pressure area during subsequent 24 hours.

Forecast track and intensity are given in the following table:

Date/Time(IST)	Position (Lat. ⁰ N/ long. ⁰ E)	Maximum sustained surface wind speed (Kmph)	Category of cyclonic disturbance
04.12.21/1730	16.9/84.8	55-65 gusting to 75	Deep Depression
04.12.21/2330	17.8/85.0	50-60 gusting to 70	Deep Depression
05.12.21/0530	18.5/85.4	45-55 gusting to 65	Deep Depression
05.12.21/1130	19.4/86.0	40-50 gusting to 60	Deep Depression
05.12.21/1730	20.1/86.7	35-45 gusting to 55	Depression

Warnings:

(i) Rainfall (warning graphics enclosed)

4th Dec.: Light to moderate rainfall at most places with heavy to very heavy rainfall at isolated places very likely over coastal Odisha, north Coastal Andhra Pradesh, and heavy rainfall at isolated places over adjoining interior Odisha and coastal districts of Gangetic West Bengal.

5th Dec.: Light to moderate rainfall at many places with heavy to very heavy rainfall at isolated places likely over Gangetic West Bengal & north Odisha and heavy rainfall at isolated places over south Assam & Meghalaya, Mizoram and Tripura.

6th Dec.: Light to moderate rainfall at many places with heavy rainfall at isolated places likely over Assam & Meghalaya, Mizoram and Tripura.

(ii) Wind warning

- Squally wind speed reaching 55-65 kmph gusting to 75 kmph prevails over westcentral Bay of Bengal. It would gradually decrease becoming 45-55 kmph gusting to 65 kmph over northwest and adjoining westcentral Bay of Bengal by tomorrow morning. It would decrease further becoming 35-45 gusting to 55 kmph by tomorrow evening over northwest Bay of Bengal.
- Squally winds speed reaching 45-55 kmph gusting to 65 kmph likely to prevail along & off North Andhra Pradesh coast during next 12 hours and along & off Odisha coast during next 24 hours.
- Squally wind speed reaching 35-45 kmph gusting to 55 kmph also likely to commence along & off West Bengal coast during next 24 hours

(iii) Sea condition

• Rough to very rough Sea conditions likely to prevail over northwest & adjoining westcentral Bay of Bengal and along & off North Andhra Pradesh – Odisha & West Bengal coasts during next 24 hours.

(iv) Fishermen Warning (warning graphics enclosed)

Fishermen are advised not to venture into westcentral & northwest Bay of Bengal and along & off north Andhra Pradesh-Odisha-West Bengal coasts during next 24 hours.

(v) Advisory to along & off shore Installations

The off-shore & alongshore operations along north Andhra Pradesh, Odisha & West Bengal coasts are advised to be suspended on 04th December 2021 to ensure safety of life & property.

(vi) EXPECTED IMPACT & ACTION SUGGESTED (For Srikakulam district of north Coastal Andhra Pradesh; Gajapati, Ganjam, Puri, Khurda, Cuttack, Jagatsinghpur & Kendrapara districts of Odisha) during next 12 hours.

A. Impact Expected

- Breaking of tree branches.
- > Localized Flooding, water logging and inundation in low lying areas due to Heavy rain.
- > Disruption of traffic in roads of major cities due to water logging leading to delayed travel.
- > Minor damage to kutcha roads.
- Damage to horticulture and standing crops in some areas due to inundation. Damage to banana, Papaya & Moring (Drumstick) trees due to strong winds.

B. Action Suggested

- Fishermen are advised not to venture into westcentral & northwest Bay of Bengal and along & off north Andhra Pradesh-Odisha-West Bengal coasts during next 24 hours.
- Check for traffic congestion on your route before leaving for your destination.
- > Follow any traffic advisories that are issued in this regard.
- > Avoid going to areas that face the water logging problems often.
- Stay in safe places.

Next Bulletin will be issued at 0230 hrs IST of tomorrow, the 05th December 2021.

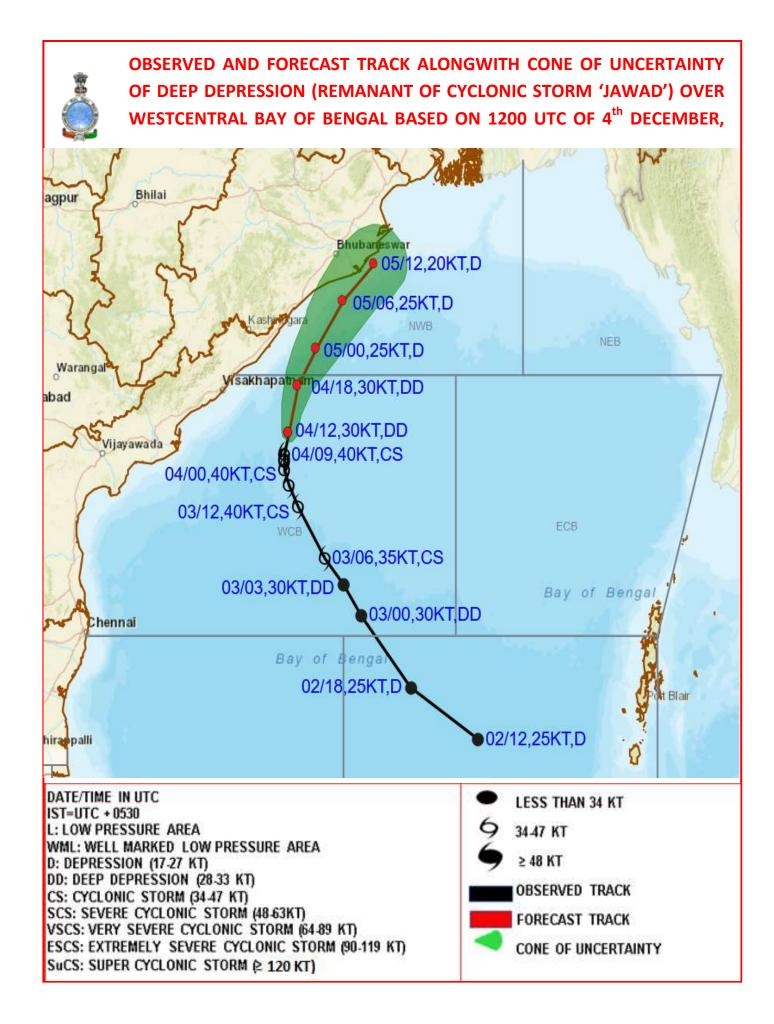
(Sunitha Devi. S) Scientist-F, RSMC, New Delhi

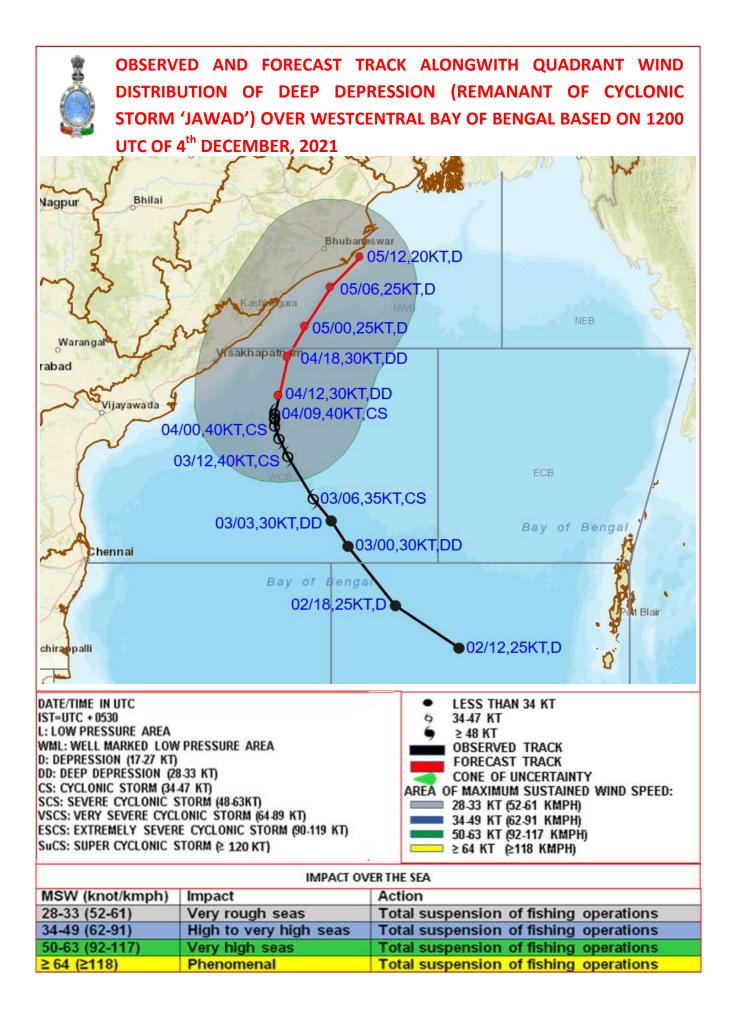
Copy to: ACWC Kolkata/ CWC Vishakhapatnam/CWC Bhubaneswar/RMC Guwahati

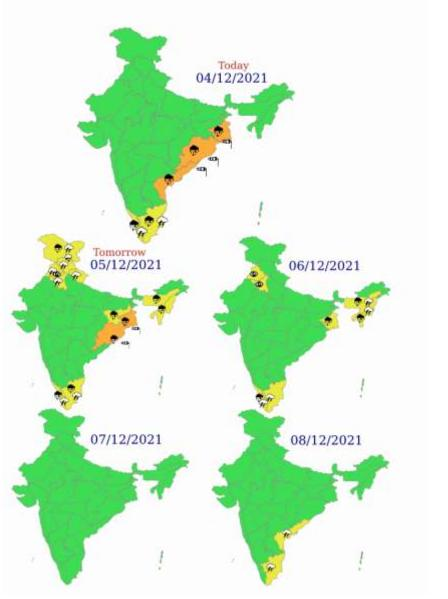
LEGEND: Heavy Rainfall: 64.5 to 115.5mm, Very Heavy Rainfall: 115.6 to 204.4mm Most Places: more than 76% of total stations, Isolated Places: Less than 25% of total stations



grage ? Aclonic Storm JAWAD 28°N 16.9°N/84.8°E 26°N 24°N 22°N WB 20°N 18°N DA GE 16°N 14°N 12°N 10°N d, 8°N ų 6°N 4°N 2°N 100°E 74°E 76°E 78°E 80°E 82°E 84°E 86°E 88°E 90°E 92°E 96°E 98°E 94°E 0 -20 -50 Celsius IMD,DELHI -10 -30 10 -70





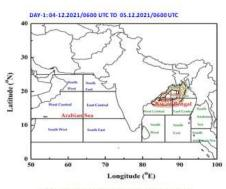


Sub-division wise heavy rainfall warning for next 5 days

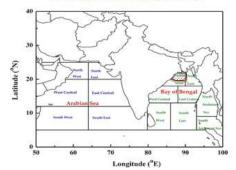



Fishermen Warning Graphics

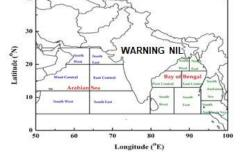
INDIA METEOROLOGICAL DEPARTMENT FISHERMAN WARNING FOR BAY OF BENGAL AND ARABIAN SEA

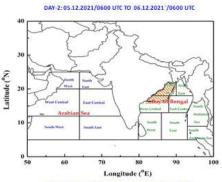


DAY-3-: 06.12.2021/0600 UTC TO 07.12.2021/0600 UTC

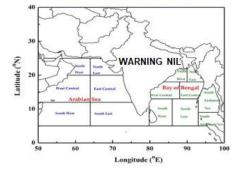








DAY-4 07.12.2021/0600 UTC TO 08.12.2021/0600 UTC



AREA UNDER FISHERMEN WARNING

